ETSITS 129 199-9 V9.0.0 (2010-01)

Technical Specification

Digital cellular telecommunications system (Phase 2+); Universal Mobile Telecommunications System (UMTS);

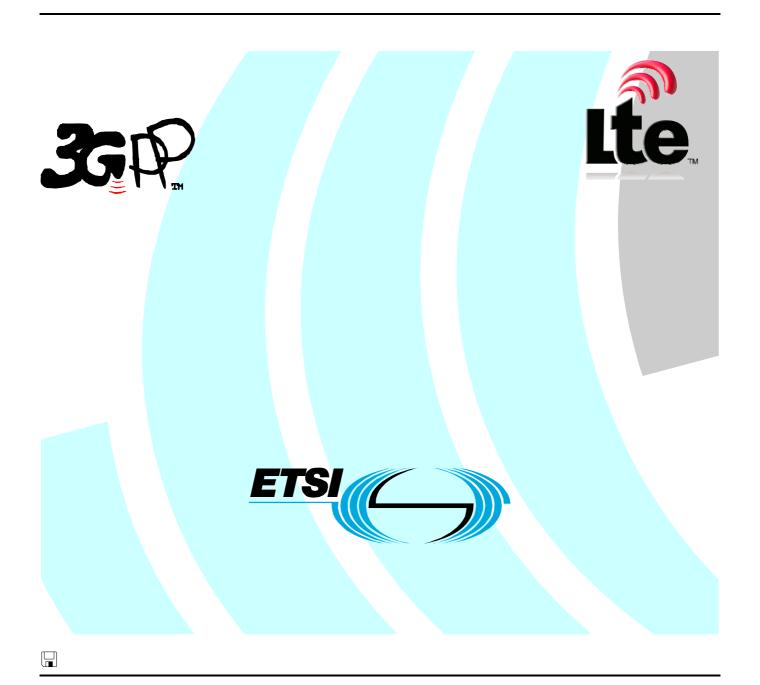
LTE;

Open Service Access (OSA);

Parlay X web services;

Part 9: Terminal location

(3GPP TS 29.199-09 version 9.0.0 Release 9)



Reference RTS/TSGC-0029199-09v900

Keywords
GSM, LTE, UMTS

ETSI

650 Route des Lucioles F-06921 Sophia Antipolis Cedex - FRANCE

Tel.: +33 4 92 94 42 00 Fax: +33 4 93 65 47 16

Siret N° 348 623 562 00017 - NAF 742 C Association à but non lucratif enregistrée à la Sous-Préfecture de Grasse (06) N° 7803/88

Important notice

Individual copies of the present document can be downloaded from: <u>http://www.etsi.org</u>

The present document may be made available in more than one electronic version or in print. In any case of existing or perceived difference in contents between such versions, the reference version is the Portable Document Format (PDF). In case of dispute, the reference shall be the printing on ETSI printers of the PDF version kept on a specific network drive within ETSI Secretariat.

Users of the present document should be aware that the document may be subject to revision or change of status.

Information on the current status of this and other ETSI documents is available at

http://portal.etsi.org/tb/status/status.asp

Copyright Notification

No part may be reproduced except as authorized by written permission. The copyright and the foregoing restriction extend to reproduction in all media.

© European Telecommunications Standards Institute 2010. All rights reserved.

DECTTM, **PLUGTESTS**TM, **UMTS**TM, **TIPHON**TM, the TIPHON logo and the ETSI logo are Trade Marks of ETSI registered for the benefit of its Members.

3GPP[™] is a Trade Mark of ETSI registered for the benefit of its Members and of the 3GPP Organizational Partners. **LTE**[™] is a Trade Mark of ETSI currently being registered

for the benefit of its Members and of the 3GPP Organizational Partners.

GSM® and the GSM logo are Trade Marks registered and owned by the GSM Association.

Intellectual Property Rights

IPRs essential or potentially essential to the present document may have been declared to ETSI. The information pertaining to these essential IPRs, if any, is publicly available for **ETSI members and non-members**, and can be found in ETSI SR 000 314: "Intellectual Property Rights (IPRs); Essential, or potentially Essential, IPRs notified to ETSI in respect of ETSI standards", which is available from the ETSI Secretariat. Latest updates are available on the ETSI Web server (http://webapp.etsi.org/IPR/home.asp).

Pursuant to the ETSI IPR Policy, no investigation, including IPR searches, has been carried out by ETSI. No guarantee can be given as to the existence of other IPRs not referenced in ETSI SR 000 314 (or the updates on the ETSI Web server) which are, or may be, or may become, essential to the present document.

Foreword

This Technical Specification (TS) has been produced by ETSI 3rd Generation Partnership Project (3GPP).

The present document may refer to technical specifications or reports using their 3GPP identities, UMTS identities or GSM identities. These should be interpreted as being references to the corresponding ETSI deliverables.

The cross reference between GSM, UMTS, 3GPP and ETSI identities can be found under http://webapp.etsi.org/key/queryform.asp.

Contents

Intelle	ectual Property Rights	2
Forew	vord	2
Forew	vord	5
Introd	luction	5
1	Scope	
2	References	
3	Definitions and abbreviations	7
3.1	Definitions	
3.2	Abbreviations	
4	Detailed service description	
	Namespaces	
5	•	
6	Sequence diagrams	
6.1	Terminal location query	
6.2	Terminal location group query	
6.3	Terminal location notification	
6.4	Terminal location notification with check immediate	
6.5	Terminal location periodic notification	
6.6	Distance notification	
6.7	Distance notification with check immediate	13
7	XML Schema data type definition	14
7.1	Latitude and Longitude values	
7.2	Accuracy values	
7.3	EnteringLeavingCriteria enumeration	
7.4	LocationInfo structure	
7.5	Void	
7.6	LocationData structure	
7.7	DelayTolerance enumeration	
8	Web service interface definition.	16
8.1	Interface: TerminalLocation	
8.1.1	Operation: GetLocation	
8.1.1.1	<u>*</u>	
8.1.1.2		
8.1.1.3		
8.1.2	Operation: GetTerminalDistance	
8.1.2.1		
8.1.2.2		
8.1.2.3		
8.1.3	Operation: GetLocationForGroup	
8.1.3.1		
8.1.3.2		
8.1.3.3		
8.2	Interface: TerminalLocationNotificationManager	
8.2.1	Operation: StartGeographicalNotification	
8.2.1.1		
8.2.1.2		
8.2.1.3		
8.2.2	Operation: StartPeriodicNotification	
8.2.2.1	•	
8.2.2.2		
8.2.2.3	1	

Liston		24
Annes	x C (informative): Change history	
B.2.11	Annex A (normative):WSDL for terminal location	
B.2.10	Clause 10: Service policies	33
B.2.9	Clause 9: Fault definitions	33
B.2.8	Clause 8: Web Service interface definition	
B.2.7	Clause 7: XML Schema data type definition	
B.2.6	Clause 6: Sequence diagrams	
B.2.5	Clause 5: Namespaces	
B.2.4	Clause 4: Detailed service description.	
B.2.3	Clause 3: Definitions and abbreviations	
B.2.2	Clause 2: References	
B.2.1	Clause 1: Scope	
	Specific Exceptions	
	General Exceptions	
	3GPP2 cdma2000 networks	
Annex	x B (informative): Description of Parlay X Web Services Part 9: Terminal location for	-
Annex	x A (normative): WSDL for terminal location	31
10	Service policies	30
9.2.4	POL0233: Distance notification not available	
9.2.3	POL0232: Periodic notification not available	
9.2.2	POL0231: Geographic notification not available	
9.2.1	POL0230: Requested accuracy not supported.	
9.2	Fault: PolicyException	
9.1.1	SVC0200: Accuracy out of limit.	
9.1	Fault: ServiceException	
9	Fault definitions	29
8.3.4.3	Referenced faults	28
8.3.4.2		
8.3.4.1	1 6	
8.3.4	Operation: DistanceNotification	
8.3.3.3		
8.3.3.2		
8.3.3.1		
8.3.3	Operation: LocationEnd	
8.3.2.3		
8.3.2.2		
8.3.2.1		
8.3.2	Operation: LocationError	
8.3.1.3		
8.3.1.2	Output message: LocationNotificationResponse	27
8.3.1.1		
8.3.1	Operation: LocationNotification	27
8.3	Interface: TerminalLocationNotification	27
8.2.4.3	Referenced faults	25
8.2.4.2	•	
8.2.4.1		
8.2.4	Operation: StartDistanceNotification	
8.2.3.3		
8.2.3.2		
8.2.3.1	•	
8.2.3	Operation: EndNotification	23

Foreword

This Technical Specification has been produced by the 3rd Generation Partnership Project (3GPP).

3GPP acknowledges the contribution of the Parlay X Web Services specifications from The Parlay Group. The Parlay Group is pleased to see 3GPP acknowledge and publish the present document, and the Parlay Group looks forward to working with the 3GPP community to improve future versions of the present document.

The contents of the present document are subject to continuing work within the TSG and may change following formal TSG approval. Should the TSG modify the contents of the present document, it will be re-released by the TSG with an identifying change of release date and an increase in version number as follows:

Version x.y.z

where:

- x the first digit:
 - 1 presented to TSG for information;
 - 2 presented to TSG for approval;
 - 3 or greater indicates TSG approved document under change control.
- y the second digit is incremented for all changes of substance, i.e. technical enhancements, corrections, updates, etc.
- z the third digit is incremented when editorial only changes have been incorporated in the document.

Introduction

The present document is part 9 of a multi-part deliverable covering the 3rd Generation Partnership Project; Technical Specification Group Core Network and Terminals; Open Service Access (OSA); Parlay X Web Services, as identified below:

"Common"
"Third party call"
"Call Notification"
"Short Messaging"
"Multimedia Messaging"
"Payment"
"Account management"
"Terminal Status"
"Terminal location"
"Call handling"
"Audio call"
"Multimedia conference"
"Address list management"
"Presence"
"Message Broadcast"
"Geocoding"
"Application driven Quality of Service (QoS)"
"Device Capabilities and Configuration
"Multimedia streaming control"
"Multimedia multicast session management"
"Content management"
"Policy"

1 Scope

The present document is Part 9 of the Stage 3 Parlay X Web Services specification for Open Service Access (OSA).

The OSA specifications define an architecture that enables application developers to make use of network functionality through an open standardized interface, i.e. the OSA APIs. The concepts and the functional architecture for the OSA are contained in 3GPP TS 23.198 [3]. The requirements for OSA are contained in 3GPP TS 22.127 [2].

The present document specifies the Terminal Location Web Service aspects of the interface. All aspects of the Terminal Location Web Service are defined here, these being:

- Name spaces.
- Sequence diagrams.
- Data definitions.
- Interface specification plus detailed method descriptions.
- Fault definitions.
- Service policies.
- WSDL Description of the interfaces.

The present document has been defined jointly between 3GPP TSG CN WG5, ETSI TISPAN and The Parlay Group.

Maintenance of up to 3GPP Rel-8 and new OSA Stage 1, 2 and 3 work beyond Rel-9 was moved to OMA in June 2008.

2 References

The following documents contain provisions which, through reference in this text, constitute provisions of the present document.

- References are either specific (identified by date of publication, edition number, version number, etc.) or non-specific.
- For a specific reference, subsequent revisions do not apply.
- For a non-specific reference, the latest version applies. In the case of a reference to a 3GPP document (including a GSM document), a non-specific reference implicitly refers to the latest version of that document *in the same Release as the present document*.
- [1] 3GPP TR 21.905: "Vocabulary for 3GPP Specifications".
- [2] 3GPP TS 22.127: "Service Requirement for the Open Services Access (OSA); Stage 1".
- [3] 3GPP TS 23.198: "Open Service Access (OSA); Stage 2".
- [4] 3GPP TS 22.101: "Service aspects; Service principles".
- [5] W3C Recommendation (2 May 2001): "XML Schema Part 2: Datatypes".

NOTE: Available at http://www.w3.org/TR/2001/REC-xmlschema-2-20010502/.

- [6] 3GPP TS 29.199-1: "Open Service Access (OSA); Parlay X web services; Part 1: Common".
- [7] ISO 6709: "Standard representation of latitude, longitude and altitude for geographic point locations".

3 Definitions and abbreviations

3.1 Definitions

For the purposes of the present document, the terms and definitions given in 3GPP TS 29.199-1 [6] apply.

3.2 Abbreviations

For the purposes of the present document, the abbreviations given in 3GPP TS 29.199-1 [6] apply.

4 Detailed service description

Terminal Location provides access to the location of a terminal through:

- Request for the location of a terminal.
- Request for the location of a group of terminals.
- Notification of a change in the location of a terminal.
- Notification of terminal location on a periodic basis.
- Location is expressed through a latitude, longitude, altitude and accuracy.

When a request for a group of terminals is made, the response may contain a full or partial set of results. This allows the service to provide results based on a number of criteria including number of terminals for which the request is made and amount of time required to retrieve the information. This allows the requester to initiate additional requests for those terminals for which information was not provided.

5 Namespaces

The Terminal Location interface uses the namespace:

http://www.csapi.org/wsdl/parlayx/terminal_location/v4_0

The TerminalLocationNotificationManager interface uses the namespace:

 $http://www.csapi.org/wsdl/parlayx/terminal_location/notification_manager/v4_0$

The TerminalLocationNotification interface uses the namespace:

http://www.csapi.org/wsdl/parlayx/terminal_location/notification/v4_0

The data types are defined in the namespace:

http://www.csapi.org/schema/parlayx/terminal location/v4 0

The 'xsd' namespace is used in the present document to refer to the XML Schema data types defined in XML Schema [5]. The use of the name 'xsd' is not semantically significant.

6 Sequence diagrams

6.1 Terminal location query

Pattern: Request / Response.

For an application to determine the location of a terminal device, it provides a terminal device address and desired accuracy, and receives the location for the device requested.

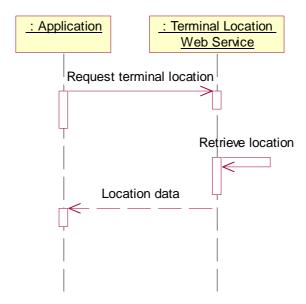


Figure 1

6.2 Terminal location group query

Pattern: Request / Response.

When an application requires the locations of a set of terminal devices, it may provide an array of terminal device addresses, including network managed group addresses, and receive the location data for the set of devices requested.

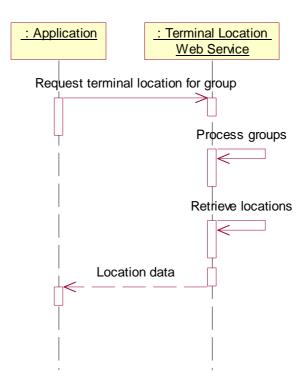


Figure 2

6.3 Terminal location notification

Pattern: Application Correlated Multiple Notification.

An application can be notified of a terminal device entering or leaving a geographical area. When a matching event occurs; a notification message will be sent to the application.

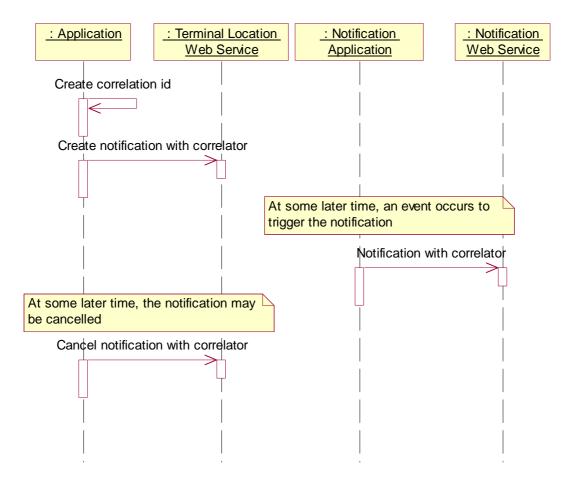


Figure 3

6.4 Terminal location notification with check immediate

In some applications, the terminal location notification will be used to watch for a specific location change. An example is a 'call when present' service, where the terminal location is checked and determined to be outside the target area, and a notification is set up to notify the application when the terminal enters the target area. Between the time of the original location determination and the time the notification is set up, the terminal could move into the target area - thus the notification on entry into the target area would not be sent.

Using the check immediate flag, after the notification is established, the terminal location will be determined, and if the terminal is in the target area, then a notification will be sent immediately. The following sequence diagram shows this scenario.

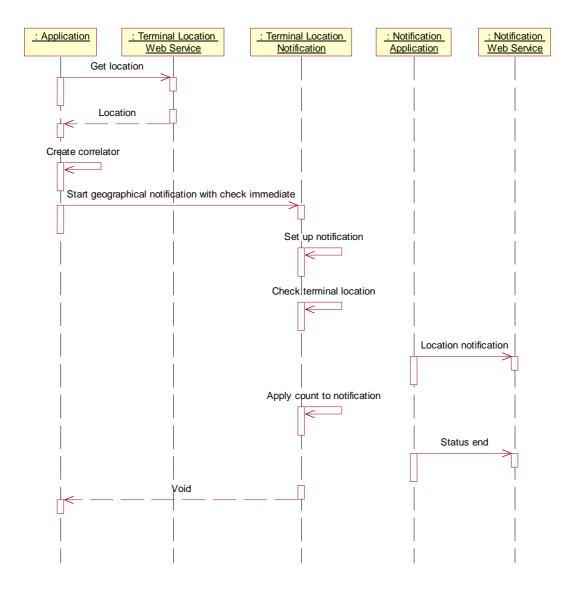


Figure 4

This sequence shows:

- The Enterprise Application checks the location of a terminal, and receives its location (in this scenario determining that the terminal is outside the target area).
- The Enterprise Application generates a correlator, and starts a notification with criteria defined to notify the Enterprise Web Service when the terminal enters the target area and the check immediate flag set to true.
- Sets up the notification to monitor terminal location.
- Check the current location of the terminal, and determine if the terminal lies inside the target area.
- In this case, the terminal is in the target area, and a notification is delivered to the Enterprise Web Service.
- The count of notifications is incremented and compared to the notification count limit.
- In this case, a single notification was requested, and the end notification message is sent.
- The startGeographicalNotification operation completes.

This scenario includes the full set of interactions in one sequence, which also shows that the notifications can be received concurrent with the creation of the notification.

6.5 Terminal location periodic notification

Pattern: Application Correlated Multiple Notification.

An application can be notified of a terminal device location on a periodic basis. At each interval, a notification message will be sent to the application.

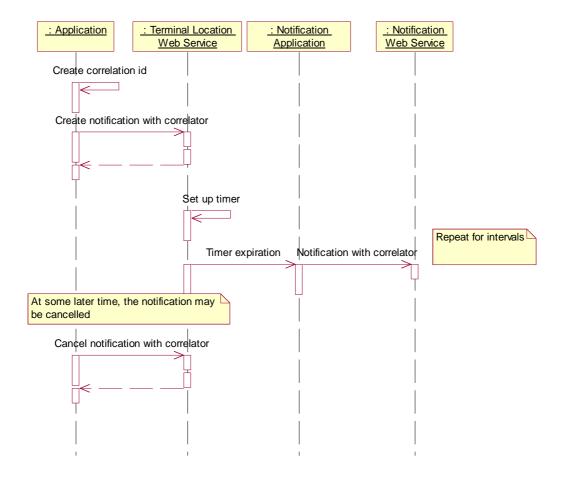


Figure 5

6.6 Distance notification

An application may request to monitor locations for two or more terminal devices and be notified either when those devices get within or beyond a specified distance, depending on selected criteria for triggering notifications. The application can be notified in the events such as:

- when all monitored devices get within the specified distance or,
- when any of the monitored devices gets within the specified distance or,
- when all monitored devices are beyond the specified distance or,
- when any of the monitored devices gets beyond the specified distance

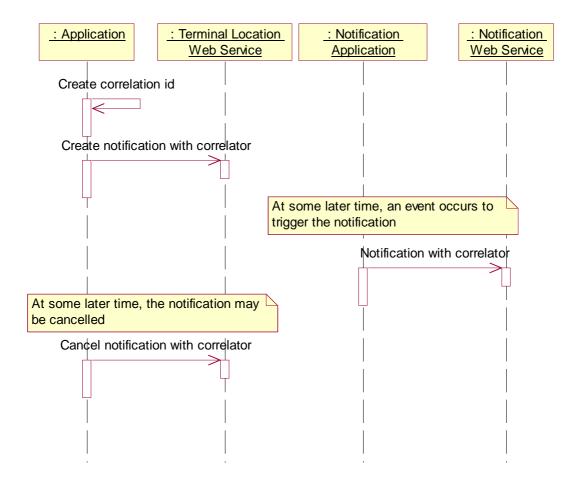


Figure 6

6.7 Distance notification with check immediate

For some applications, the distance notification could be used to watch for a specific event; for example when two terminal devices get close to each other within a specified distance. Using the check immediate flag, after the notification is established, the terminal locations will be determined, and if both terminals are within a specified distance, then a notification will be sent immediately if the criteria is AllWithinDistance. The following sequence diagram shows such scenario.

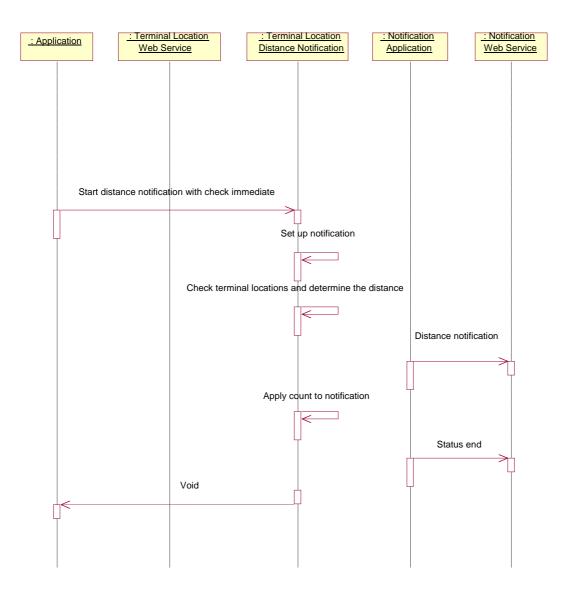


Figure 7

7 XML Schema data type definition

7.1 Latitude and Longitude values

Latitude and longitude values used in the present document follow the conventions of the ISO 6709 [7] specification, as it applies to latitudes and longitudes specified using decimal degrees.

Latitude values are expressed as floating point numbers in the range -90.0000 to +90.0000, using decimal degrees (as opposed to minutes and seconds). Positive values indicate locations north of and on the equator. Negative values indicate locations south of the equator.

Longitude values are expressed as floating point numbers in the range -180.0000 to +180.0000, using decimal degrees (as opposed to minutes and seconds). Positive values indicate locations east of and on the prime meridian (Greenwich). Negative values indicate locations west of the prime meridian up to the 180^{th} meridian.

7.2 Accuracy values

Two accuracy values are used in some of the operations. These values express the desire of the application for the location information to be provided by the Web Service. The choice of values may influence the price that the Service Provider charges.

The 'requested accuracy' expresses the range in which the application wishes to receive location information. This may influence the choice of location technology to use (for instance, cell sector location may be suitable for requests specifying 1 000 meters, but GPS technology may be required for requests below 100 meters).

The 'acceptable accuracy' expresses the range that the application considers useful - if the location cannot be determined within this range, then the application would prefer not to receive the information. For instance, a taxi tracking service to determine the closest taxi to a person may not be useful if the accuracy cannot be provided within 1 000 meters to provide prompt service. This will also reduce customer satisfaction issues, since results that are not useful can be handled appropriately for billing (e.g. Service Provider may choose not to bill for these).

In triggered notifications, a tracking accuracy is defined. This accuracy refers not to the accuracy for the area being checked against, but rather for the accuracy of the technology used to track the terminal. For instance, a fine grained tracking accuracy would be suitable for tracking the terminal entering a specific location, like a person arriving at a destination building. A coarse grained tracking accuracy would be appropriate for determining when a person has arrived at a city after a plane trip or a truck nearing the vicinity of a warehouse.

The "maximum_age" expresses the maximum age that the application considers useful. This can be used by the service provider to supply cached location information rather than always do a direct network location request.

The "response time" expresses the expected response time from an application point of view. If the network is unable to respond within the desired time frame the application would prefer not to have the information as it may no longer be useful.

The "tolerance" expresses the priority of response time versus accuracy. If the application is delay tolerant the network is expected to return a location with the requested accuracy even if this means not complying with the requested response time. The application can also indicate that it is more important that the location information is returned within the requested time even if this implies that the requested accuracy can not be fulfilled. An indication of "no delay" which implies that the application expects the service provider to return any current location estimate immediately.

7.3 EnteringLeavingCriteria enumeration

Indicator for whether the notification is related to entering an area or leaving an area.

Enumeration	Description
Entering	Terminal is entering an area
Leaving	Terminal is leaving an area

7.4 LocationInfo structure

Location information represented as a coordinate.

Name	Type	Optional	Description
Latitude	xsd:float	No	Location latitude
Longitude xsd:float		No	Location longitude
Altitude	xsd:float	Yes	Location altitude
Accuracy	xsd:int	No	Accuracy of location provided in meters
Timestamp	xsd:dateTime	No	Date and time that location was collected

7.5 Void

7.6 LocationData structure

Data structure containing device address, retrieval status and location information. As this can be related to a query of a group of terminal devices, the ReportStatus element is used to indicate whether the information for the device was retrieved or not, or if an error occurred.

Name	Туре	Optional	Description
Address	xsd:anyURI	No	Address of the terminal device to which the location information applies
ReportStatus	common:RetrievalSta tus	No	Status of retrieval for this terminal device address
CurrentLocation	LocationInfo	Yes	Location of terminal. It is only provided if ReportStatus=Retrieved.
ErrorInformation	common:ServiceError	Yes	If ReportStatus=Error, this is the reason for the error. Error due to privacy verification will be expressed as POL0002 in the ServiceError.

7.7 DelayTolerance enumeration

Enumeration of the delay tolerance items that forms part of the location request.

Enumeration	Description
NoDelay	The server should immediately return any location estimate that it currently has. If no estimate is available, the server shall return the failure indication and may optionally initiate procedures to obtain a location estimate (e.g. to be available for a later request).
LowDelay	Fulfilment of the response time requirement takes precedence over fulfilment of the accuracy requirement. The server shall return any current location estimate with minimum delay. The server shall attempt to fulfil any accuracy requirement, but in doing so shall not add any additional delay (i.e. a quick response with lower accuracy is more desirable than waiting for a more accurate response).
DelayTolerant	Fulfilment of the accuracy requirement takes precedence over fulfilment of the response time requirement. If necessary, the server should delay providing a response until the accuracy requirement of the requesting application is met. The server shall obtain a current location with regard to fulfilling the accuracy requirement.

7.8 DistanceCriteria enumeration

Indicates what events can trigger distance notification.

Enumeration	Description
AllWithinDistance	All monitored devices are within the specified
	distance
AnyWithinDistance	Any of monitored devices gets within the specified distance
AllBeyondDistance	All monitored devices are beyond the specified distance
AnyBeyondDistance	Any of monitored devices gets beyond the specified distance

8 Web service interface definition

8.1 Interface: TerminalLocation

Request the location for a terminal.

8.1.1 Operation: GetLocation

This operation is intended to retrieve the location for a single terminal. The accuracy requested is the desired accuracy for the response. The acceptable accuracy is the limit acceptable to the requester. If the accuracy requested cannot be supported, a PolicyException (POL0230) will be returned to the application. If the accuracy of the location is not within the acceptable accuracy limit, then the location will not be returned, instead a ServiceException (SVC0200) will be returned. The URI provided is for a single terminal, not a group URI. If a group URI is provided, a PolicyException will be returned to the application. If the requester is not authorized to retrieve location info, a PolicyException(POL0002) will be returned.

If tolerance is indicated this affects the priority of accuracy, response time and maximum estimate age.

8.1.1.1 Input message: GetLocationRequest

Part name	Part type	Optional	Description
Requester	xsd:anyURI	Yes	It identifies the entity that is requesting the information.
			The application invokes this operation on behalf of this entity.
			However, it should NOT be assumed that the application has
			authenticated the requester. If this part is not present, the
			requesting entity is the application itself.
Address	xsd:anyURI	No	Address of the terminal device for which the location information is
			requested
RequestedAccuracy	xsd:int	No	Accuracy of location information requested
AcceptableAccuracy	xsd:int	No	Accuracy that is acceptable for a response
MaximumAge	common:TimeMetric	Yes	Maximum acceptable age, in seconds, of the location information
			that is returned
ResponseTime	common:TimeMetric	Yes	Indicates the maximum time that the application can accept to wait
			for a response
Tolerance	DelayTolerance	No	Indicates the priority of response time versus accuracy

8.1.1.2 Output message: GetLocationResponse

Part name	Part type	Optional	Description
Result	LocationInfo	No	Location of the terminal for which location information was requested

8.1.1.3 Referenced faults

ServiceException from 3GPP TS 29.199-1 [6]:

- SVC0001: Service error.
- SVC0002: Invalid input value.
- SVC0004: No valid address(es) if the requested terminal device address does not exist.
- SVC0200: Accuracy out of limit.

PolicyException from 3GPP TS 29.199-1 [6]:

- POL0001: Policy error.
- POL0002: Privacy error.
- POL0006: Groups not allowed.
- POL0230: Requested accuracy not supported.

8.1.2 Operation: GetTerminalDistance

This operation is intended to determine the distance of a terminal from a location. The URI provided is for a single terminal, not a group URI. If a group URI is provided, a PolicyException will be returned to the application.

8.1.2.1 Input message: GetTerminalDistanceRequest

Part name	Part type	Optional	Description
Requester	xsd:anyURI	Yes	It identifies the entity that is requesting the information. The application invokes this operation on behalf of this entity. However, it should NOT be assumed that the application has authenticated the requester. If this part is not present, the requesting entity is the application itself.
Address	xsd:anyURI	No	Address of terminal to check
Latitude	xsd:float	No	Latitude of the location to measure from
Longitude	xsd:float	No	Longitude of the location to measure from

8.1.2.2 Output message: GetTerminalDistanceResponse

Part name	Part type	Optional	Description
Result	xsd:int	No	Distance from terminal to the location specified in meters

8.1.2.3 Referenced faults

ServiceException from 3GPP TS 29.199-1 [6]:

• SVC0001: Service error.

• SVC0002: Invalid input value.

• SVC0004: No valid address(es) – if the requested terminal device address does not exist.

PolicyException from 3GPP TS 29.199-1 [6]:

• POL0001: Policy error.

• POL0002: Privacy error.

• POL0006: Groups not allowed.

8.1.3 Operation: GetLocationForGroup

The getLocationForGroup operation initiates a retrieval activity, where one or more terminals, or groups of terminals, may have their locations determined. The accuracy requested is the desired accuracy for the response. If the accuracy requested is not supported, a PolicyException (POL0230) will be returned to the application. If the location retrieved is not within the acceptable accuracy limit, then the location data will contain a ServiceError (SVC0200).

If tolerance is indicated this affects the priority of accuracy, response time and maximum estimate age.

The Web Service may return a result set that does not include complete information, allowing the Web Service implementation to choose to deliver a partial set of results to accommodate other conditions, such as avoiding timeouts. In this case, the addresses for which no attempt was made to provide data will be marked NotRetrieved in the result for each address for which a location retrieved was not attempted.

8.1.3.1 Input message: GetLocationForGroupRequest

Part name	Part type	Optional	Description	
Requester	xsd:anyURI	Yes	It identifies the entity that is requesting the information. The application invokes this operation on behalf of this entity. However, it should NOT be assumed that the application has authenticated the requester. If this part is not present, the requesting entity is the application itself.	
Addresses	xsd:anyURI [1unbounded]	No	List of URIs to get location for, including group URIs	
RequestedAccuracy	xsd:int	No	Accuracy of location requested in meters	
AcceptableAccuracy	xsd:int	No	Accuracy that is acceptable for a response in meters	
MaximumAge	common:TimeMetric	Yes	Maximum acceptable age, in seconds, of the location information that is returned	
ResponseTime	common:TimeMetric	Yes	Indicates the maximum time that the application can accept to wait for a response	
Tolerance	DelayTolerance	No	Indicates the priority of response time versus accuracy	

8.1.3.2 Output message: GetLocationForGroupResponse

Part name	Part type	Optional	Description
Result	LocationData [1unbounded]	No	Set of results for the request

8.1.3.3 Referenced faults

ServiceException from 3GPP TS 29.199-1 [6]:

• SVC0001: Service error.

• SVC0002: Invalid input value.

• SVC0004: No valid addresses.

• SVC0006: Invalid group.

PolicyException from 3GPP TS 29.199-1 [6]:

• POL0001: Policy error.

• POL0002: Privacy error.

• POL0003: Too many addresses.

POL0006: Groups not allowed.

POL0007: Nested groups not allowed.

POL0013: Addresses duplication

POL0230: Requested accuracy not supported.

8.2 Interface: TerminalLocationNotificationManager

Set up notifications for terminal location events using geographical based definitions.

8.2.1 Operation: StartGeographicalNotification

Notifications of location changes are made available to applications. The number and duration of notifications may be requested as part of the setup of the notification or may be governed by service policies, or a combination of the two.

If CheckImmediate is set to true, then the notification will be set up, and then the current value of the terminal location will be checked. If the terminal location is within the radius provided and the criteria is Entering or is outside the radius and the criteria is Leaving, a notification will be sent to the application. This notification will count against the count requested. This addresses the case where the location of the device changes during the time the notification is being set up, which may be appropriate in some applications.

The correlator provided in the reference must be unique for this Web Service at the time the notification is initiated, otherwise a ServiceException (SVC0005) will be returned to the application.

If the frequency requested is more often than allowed by the service policy, then the value in the service policy will be used. If the duration requested exceeds the time allowed in the service policy, then the value in the service policy will be used. If the notification period (duration) ends before all of the notifications (count) have been delivered, then the notification terminates. In all cases, when the notifications have run their course (by duration or count), an end of notifications message will be provided to the application.

Service policies may govern what count values can be requested, including maximum number of notifications allowed and whether unlimited notifications can be requested (i.e. either by not specifying the optional Count message part or by specifying it with a value of zero). If the count value requested is not in policy, a PolicyException (POL0004 or POL0005 as appropriate) will be returned.

The criteria will be met when the terminal enters the area defined as the circle of the radius provided around the point provided (latitude, longitude). The tracking accuracy provided will determine how fine grained the determination of where the terminal is at is. A tracking accuracy with a high value (coarse grained tracking) may result in more or less notifications (false notifications or missed notifications) than actual entries and exits from the area defined.

Service policies govern what values can be provided for tracking accuracy, including a minimum number of meters for tracking accuracy that can be requested. If the value provided is not within policy, a PolicyException (POL0230) will be returned.

8.2.1.1 Input message: StartGeographicalNotificationRequest

Part name	Part type	Optional	Description	
Reference	common:SimpleReference	No	Notification endpoint definition	
Requester	xsd:anyURI	Yes	It identifies the entity that is requesting location event	
			notification. The application invokes this operation on	
			behalf of this entity. However, it should NOT be assumed that the application has authenticated the requester. If this	
			part is not present, the requesting entity is the application	
			itself.	
Addresses	xsd:anyURI	No	Addresses of terminals to monitor	
	[1unbounded]			
Latitude	xsd:float	No	Latitude of center point	
Longitude	xsd:float	No	Longitude of center point	
Radius	xsd:float	No	Radius of circle around center point in meters	
TrackingAccuracy	xsd:float	No	Number of meters of acceptable error in tracking distance	
Criteria	EnteringLeavingCriteria	No	Indicates whether the notification should occur when the	
			terminal enters or leaves the target area	
CheckImmediate	xsd:boolean	No	Check location immediately after establishing notification	
Frequency	common:TimeMetric	No	Maximum frequency of notifications (can also be	
			considered minimum time between notifications)	
Duration	common:TimeMetric	Yes	Period of time notifications are provided for. If set to '0'	
			(zero), a default duration time, which is specified by the	
			service policy, will be used. If the parameter is omitted, the	
			notifications will continue until the maximum duration time,	
			which is specified by the service policy, unless the	
			notifications are stopped by endNotificationRequest.	
Count	xsd:int	Yes	Maximum number of notifications. For no maximum, either	
			do not specify this part or specify a value of zero.	

8.2.1.2 Output message: StartGeographicalNotificationResponse

Part name	Part type	Optional	Description
None			

8.2.1.3 Referenced faults

ServiceException from 3GPP TS 29.199-1 [6]:

• SVC0001: Service error.

• SVC0002: Invalid input value.

• SVC0004: No valid addresses.

• SVC0005: Duplicate correlator.

• SVC0006: Invalid group.

PolicyException from 3GPP TS 29.199-1 [6]:

• POL0001: Policy error.

• POL0002: Privacy error.

• POL0003: Too many addresses.

• POL0004: Unlimited notifications not supported.

• POL0005: Too many notifications requested.

• POL0006: Groups not allowed.

• POL0007: Nested groups not allowed.

• POL0009: Invalid frequency requested.

• POL0013: Addresses duplication

- POL0230: Requested accuracy not available.
- POL0231: Geographic notification not available.

8.2.2 Operation: StartPeriodicNotification

Periodic notifications provide location information for a set of terminals at an application defined interval. The accuracy requested is the desired accuracy for the response. If the accuracy requested is not supported, a PolicyException (POL0230) will be returned to the application.

8.2.2.1 Input message: StartPeriodicNotificationRequest

Part name	Part type	Optional	Description	
Reference	common:SimpleReference	No	Notification endpoint definition	
Requester	xsd:anyURI	Yes	It identifies the entity that is requesting location event notification. The application invokes this operation on behalf of this entity. However, it should NOT be assumed that the application has authenticated the requester. If this part is not present, the requesting entity is the application itself.	
Addresses	xsd:anyURI [1unbounded]	No	Addresses of terminals to monitor	
RequestedAccuracy	xsd:int	No	Accuracy of location requested in meters	
Frequency	common:TimeMetric	No	Maximum frequency of notifications (can also be considered minimum time between notifications)	
Duration	common:TimeMetric	Yes	Length of time notifications occur for, do not specify to use default notification time defined by service policy	

8.2.2.2 Output message: StartPeriodicNotificationResponse

Part name	Part type	Optional	Description
None			

8.2.2.3 Referenced faults

ServiceException from 3GPP TS 29.199-1 [6]:

- SVC0001: Service error.
- SVC0002: Invalid input value.
- SVC0004: No valid addresses.
- SVC0005: Duplicate correlator.
- SVC0006: Invalid group.

PolicyException from 3GPP TS 29.199-1 [6]:

- POL0001: Policy error.
- POL0002: Privacy error.
- POL0003: Too many addresses.
- POL0006: Groups not allowed.
- POL0007: Nested groups not allowed.
- POL0009: Invalid frequency requested.
- POL0013: Addresses duplication

- POL0230: Requested accuracy not available.
- POL0232: Periodic notification not available.

8.2.3 Operation: EndNotification

The application may end a notification (either type) using this operation.

Until this operation returns, notifications may continue to be received by the application.

An end of notification (endNotification) message will not be delivered to the application for a notification ended using this operation.

8.2.3.1 Input message: EndNotificationRequest

Part name	Part type	Optional	Description
Correlator	xsd:string	No	Correlator of request to end

8.2.3.2 Output message: EndNotificationResponse

Part name	Part type	Optional	Description
None			

8.2.3.3 Referenced faults

ServiceException from 3GPP TS 29.199-1 [6]:

• SVC0001: Service error.

• SVC0002: Invalid input value.

PolicyException from 3GPP TS 29.199-1 [6]:

• POL0001: Policy error.

8.2.4 Operation: StartDistanceNotification

Notifications of distance changes between monitored devices are made available to applications. The number and duration of notifications can requested as a part of a setup of the notification or maybe governed by service policies, or a combination of the two.

The correlator provided in the reference must be unique for this Web Service at the time the notification is initiated, otherwise a ServiceException (SVC0005) will be returned to the application.

When specified, the ReferenceAddresses indicates device(s) that will be used as reference device(s) from which the distance towards each of monitored devices specified in MonitoredAddresses will be considered when evaluating criteria for triggering notifications.

When multiple devices are indicated in the ReferenceAddresses, then the following applies:

- Monitored device is considered to be "within a distance", when it is "within a distance" with at least one of the reference devices
- Monitored device is considered to be "beyond a distance", when it is "beyond a distance" from all specified reference devices.

If the same device is indicated in the ReferenceAddresses and the MonitoredAddresses then the distance between "them" (that is zero) is not counted for a criteria evaluation.

If the ReferenceAddresses is not specified, then the distance between each of monitored devices will be considered when evaluating criteria to trigger notifications.

The maximum number of device addresses that can be specified for ReferenceAddresses and MonitoredAddresses is governed by the service policy. If the values provided there are not within the policy, a PolicyException (POL0003) will be returned.

If the CheckImmediate is set to true, then notifications will be set up. The current value of the terminal device locations will be checked to determine the distances, and the application will be notified in the following situations:

- if all monitored devices are within the distance provided and the criteria is AllWithinDistance
- if any of monitored devices is within the distance provided and the criteria is AnyWithinDistance
- if all monitored devices are beyond the specified distance and the criteria is AllBeyondDistance
- if any of monitored devices is beyond the specified distance and the criteria is AnyBeyondDistance

If the frequency requested is more often than allowed by the service policy, then the value in the service policy will be used. If the duration requested exceeds the time allowed in the service policy, then the value in the service policy will be used. If the notification period (duration) ends before all of the notifications (count) have been delivered, then the notification terminates. When the notifications have run their course (by duration or count), an end of notifications message will be provided to the application.

Service policies may govern what count values can be requested, including maximum number of notifications allowed and whether unlimited notifications can be requested (i.e. either by not specifying the optional Count message part or by specifying it with a value of zero). If the count value requested is not in policy, a PolicyException (POL0004 or POL0005 as appropriate) will be returned.

The tracking accuracy provided will determine how fine grained the determination of where the terminal is at is. A tracking accuracy with a high value (coarse grained tracking) may result in more or less notifications (false notifications or missed notifications) than actual entries and exits from the area defined.

Service policies govern what values can be provided for tracking accuracy, including a minimum number of meters for tracking accuracy that can be requested. If the value provided is not within policy, a PolicyException (POL0230) will be returned.

8.2.4.1 Input message: StartDistanceNotificationRequest

Part name	Part type	Optional	Description
Reference	common:SimpleReference	No	Notification endpoint definition
Requester	xsd:anyURI	Yes	It identifies the entity that is requesting distance event notification. The application invokes this operation on behalf of this entity. However, it should NOT be assumed that the application has authenticated the requester. If this part is not present, the requesting entity is the application itself.
ReferenceAddresses	xsd:anyURI [0unbounded]	Yes	If specified, indicates address of each device that will be used as reference devices from which the distances towards monitored devices indicated in the Addresses will be monitored.
MonitoredAddresses	xsd:anyURI [1unbounded]	No	Contains addresses of devices to monitor. If the ReferenceAddress is specified, then the distance between each monitored device and reference device(s) will be monitored. If the ReferenceAddress is not present, then the distance between each of the monitored devices will be monitored. Note that in that case there must be at least two addresses specified here.
Distance	xsd:float	No	Distance between devices that shall be monitored
TrackingAccuracy	xsd:float	No	Number of meters of acceptable error in tracking distance.
Criteria	DistanceCriteria	No	Indicates when the notification should occur.
CheckImmediate	xsd:boolean	No	Check location immediately after establishing notification
Frequency	common:TimeMetric	No	Maximum frequency of notifications (can also be considered minimum time between notifications)
Duration	common:TimeMetric	Yes	Period of time notifications are provided for. If set to '0' (zero), a default duration time, which is specified by the service policy, will be used. If the parameter is omitted, the notifications will continue until the maximum duration time, which is specified by the service policy, unless the notifications are stopped by endNotificationRequest.
Count	xsd:int	Yes	Maximum number of notifications. For unlimited number of notifications, either do not specify this part or specify a value of zero.

8.2.4.2 Output message: StartDistanceNotificationResponse

Part name	Part type	Optional	Description
None			

8.2.4.3 Referenced faults

ServiceException from 3GPP TS 29.199-1 [6]:

• SVC0001: Service error.

• SVC0002: Invalid input value.

• SVC0004: No valid addresses.

• SVC0005: Duplicate correlator.

• SVC0006: Invalid group.

PolicyException from 3GPP TS 29.199-1 [6]:

• POL0001: Policy error.

- POL0002: Privacy error.
- POL0003: Too many addresses.
- POL0004: Unlimited notifications not available.
- POL0005: Too many notifications requested.
- POL0006: Groups not allowed.
- POL0007: Nested groups not allowed.
- POL0009: Invalid frequency requested.
- POL0013: Addresses duplication
- POL0230: Requested accuracy not available.
- POL0233: Distance notification not available.

8.3 Interface: TerminalLocationNotification

Notification interface to which notifications are delivered.

8.3.1 Operation: LocationNotification

When the location of a monitored device changes a notification is delivered to the application with the new location information. If a group identifier was used, the terminal device URI is provided, not the group URI.

8.3.1.1 Input message: LocationNotificationRequest

Part	Part type	Optional	Description
name			
Correlator	xsd:string	No	Correlator provided in request to set up this notification
Data	LocationData [1unbounded]	No	Location information for terminal
Criteria	EnteringLeavingCriteria	Yes	Indicates whether the notification was caused by the terminal entering or leaving the target area. (This part is provided for geographical notifications, not for periodic notifications)

8.3.1.2 Output message: LocationNotificationResponse

Part name	Part type	Optional	Description
None			

8.3.1.3 Referenced faults

None.

8.3.2 Operation: LocationError

The location error message is sent to the application to indicate that the notification for a terminal, or for the whole notification, is being cancelled by the Web Service.

8.3.2.1 Input message: LocationErrorRequest

Part name	Part type	Optional	Description
Correlator	xsd:string	No	Correlator provided in request to set up this notification.
Address	xsd:anyURI	Yes	Address of terminal if the error applies to an individual terminal, or not specified if it applies to the whole notification.
Reason	common:ServiceError	No	Reason notification is being discontinued.

8.3.2.2 Output message: LocationErrorResponse

Part name	Part type	Optional	Description
None			

8.3.2.3 Referenced faults

None.

8.3.3 Operation: LocationEnd

The notifications have completed for this correlator. This message will be delivered when the duration or count for notifications have been completed. This message will not be delivered in the case of an error ending the notifications or deliberate ending of the notifications (using endNotification operation).

8.3.3.1 Input message: LocationEndRequest

Part name	Part type	Optional	Description
Correlator	xsd:string	No	Correlator provided in request to set up this notification.

8.3.3.2 Output message: LocationEndResponse

Part name	Part type	Optional	Description
None			

8.3.3.3 Referenced faults

None.

8.3.4 Operation: DistanceNotification

When monitored terminal devices (all or any of them, depending on the selected criteria) get(s) within a specified distance to the reference terminal device (or to each other, in case no reference device address is specified) or when the monitored devices (all or any of them, depending on the selected criteria) get(s) beyond the specified distance from the reference terminal device(s) (or beyond each other, in case no reference address is specified), a notification is delivered to the application.

8.3.4.1 Input message: DistanceNotificationRequest

Part name	Part type	Optional	Description
Correlator	xsd:string	No	Correlator provided in request to set up this notification
Data	LocationData [1unbounded]	No	Location information for terminals
Criteria	DistanceCriteria	No	Indicates criteria that triggered the notification

8.3.4.2 Output message: DistanceNotificationResponse

Part name	Part type	Optional	Description
None			

8.3.4.3 Referenced faults

None.

9 Fault definitions

New fault definitions for this service.

9.1 Fault: ServiceException

9.1.1 SVC0200: Accuracy out of limit.

Name	Description
Message Id	SVC0200
Text	Accuracy of location is not within acceptable limit.
Variables	None

9.2 Fault: PolicyException

9.2.1 POL0230: Requested accuracy not supported.

Name	Description
Message Id	POL0230
Text	Requested accuracy is not supported.
Variables	None

9.2.2 POL0231: Geographic notification not available

Name	Description
Message Id	POL0231
Text	Geographic notification is not available
Variables	None

9.2.3 POL0232: Periodic notification not available

Name	Description
Message Id	POL0232
Text	Periodic notification is not available
Variables	None

9.2.4 POL0233: Distance notification not available

Name	Description	
Message Id	POL0233	
Text	Distance notification not available	
Variables	None	

10 Service policies

Name	Туре	Description
MinimumAccuracy	xsd:int	Minimum value for requested accuracy
MinimumAcceptableAccuracy	xsd:int	Minimum value for acceptable accuracy
MinimumTrackingAccuracy	xsd:int	Minimum value for tracking accuracy
GeographicalNotificationAvailable	xsd:boolean	Can notifications be set on a geography
PeriodicNotificationAvailable	xsd:boolean	Can a periodic notification be set up
AltitudeAlwaysAvailable	xsd:boolean	Is altitude available for all location responses
AltitudeSometimesAvailable	xsd:boolean	Is altitude available for some or all location responses (if
		AltitudeAlwaysAvailable is true, this is also true)
MaximumNotificationAddresses	xsd:int	Maximum number of addresses for which a notification can
		be set up
MaxNumReferenceAddresses	xsd:int	Maximum number of reference device addresses that can be
		specified for distance related notifications
MaxNumMonitoredAddresses	xsd:int	Maximum number of monitored device addresses that can be
		specified for distance related notifications
MaximumNotificationFrequency	common:TimeMetric	Maximum rate of notification delivery (also can be considered
		minimum time between notifications)
DefaultNotificationDuration	common:TimeMetric	Default amount of time a notification will be set up for
MaximumNotificationDuration	common:TimeMetric	Maximum amount of time a notification may be set up for
MaximumCount	xsd:int	Maximum number of notifications that may be requested
UnlimitedCountAllowed	xsd:boolean	Allowed to specify unlimited notification count (i.e. either by
		not specifying the optional Count message part in
		StartGeographicalNotificationRequest or by specifying a
		value of zero)
GroupSupport	xsd:boolean	Groups URIs may be used
NestedGroupSupport	xsd:boolean	Are nested groups supported in group definitions
AddressesDuplicationNotAllowed	xsd:boolean	Is duplication addresses supported for location operations

NOTE: For service policy – "AddressesDuplicationNotAllowed", If alias/group is used,

- 1. Parlay X GW with Identity Management Framework support can verify that indeed there is a duplicate.
- 2. If network capability supports alias/group and the Parlay-X GW without Identity Management Framework supporting, then the policy exception of addresses duplication may not have effect fully.
- 3. If network capability don't support alias/group and the Parlay-X GW without Identity Management Framework supporting, the Parlay-X GW should reject the alias/group.

Annex A (normative): WSDL for terminal location

The document/literal WSDL representation of this interface specification is compliant to 3GPP TS 29.199-1 [6] and is contained in text files;

- parlayx_terminal_location_interface_4_0.wsdl
- parlayx_terminal_location_notification_interface_4_0.wsdl
- parlayx_terminal_location_notification_manager_interface_4_0.wsdl
- parlayx_terminal_location_notification_manager_service_4_0.wsdl
- parlayx_terminal_location_notification_service_4_0.wsdl
- parlayx_terminal_location_service_4_0.wsdl
- parlayx_terminal_location_types_4_0.xsd

which accompany the present document.

The WSDL files have been verified using the following files:

- 9_wsdl2Java_axis-1_4.bat
- 9_wsdl2Java_axis2-1_4_1.bat

which accompany the present document.

Annex B (informative): Description of Parlay X Web Services Part 9: Terminal location for 3GPP2 cdma2000 networks

This annex is intended to define the OSA Parlay X Web Services Stage 3 interface definitions and it provides the complete OSA specifications. It is an extension of OSA Parlay X Web Services specifications capabilities to enable operation in cdma2000 systems environment. They are in alignment with 3GPP2 Stage 1 requirements and Stage 2 architecture defined in:

[1] 3GPP2 X.S0011-D: 'cdma2000 Wireless IP Network Standard ", Version 1.1

[2] 3GPP2 S.R0037-0: "IP Network Architecture Model for cdma2000 Spread Spectrum Systems",

Version 3.0

[3] 3GPP2 X.S0013-A: "All-IP Core Network Multimedia Domain"

These requirements are expressed as additions to and/or exclusions from the 3GPP specification. The information given here is to be used by developers in 3GPP2 cdma2000 network architecture to interpret the 3GPP OSA specifications.

B.1 General Exceptions

The terms 3GPP and UMTS are not applicable for the cdma2000 family of standards. Nevertheless these terms are used (3GPP TR 21.905) mostly in the broader sense of "3G Wireless System". If not stated otherwise there are no additions or exclusions required.

CAMEL mappings are not applicable for cdma2000 systems.

B.2 Specific Exceptions

B.2.1 Clause 1: Scope

There are no additions or exclusions.

B.2.2 Clause 2: References

There are no additions or exclusions.

B.2.3 Clause 3: Definitions and abbreviations

There are no additions or exclusions.

B.2.4 Clause 4: Detailed service description

There are no additions or exclusions.

B.2.5 Clause 5: Namespaces

There are no additions or exclusions.

B.2.6 Clause 6: Sequence diagrams

There are no additions or exclusions.

B.2.7 Clause 7: XML Schema data type definition

There are no additions or exclusions.

B.2.8 Clause 8: Web Service interface definition

There are no additions or exclusions.

B.2.9 Clause 9: Fault definitions

There are no additions or exclusions.

B.2.10 Clause 10: Service policies

There are no additions or exclusions.

B.2.11 Annex A (normative): WSDL for terminal location

There are no additions or exclusions.

Annex C (informative): Change history

Change history									
Date	TSG#	TSG Doc.	CR	Rev	Subject/Comment	Cat	Old	New	
Jun 2006	CT_32	CP-060211	0005		Parameterization for requester of Terminal Location Web service	В	6.3.0	7.0.0	
Dec 2006	CT_34	CP-060604	0007		Complete the description of the new requester message part	F	7.0.0	7.1.0	
Mar 2007	CT_35	CP-070048	0010			С	7.1.0	7.2.0	
Mar 2007	CT_35	CP-070045	0009		Add OSA Parlay Web Services support for 3GPP2 networks	Α	7.1.0	7.2.0	
Mar 2007					Editorial: Aligned 5 Namespaces		7.2.0	7.2.1	
Jun 2007					Renamed in Introduction Part 18: "Device management" to "Device		7.2.1	7.2.2	
					Capabilities and Configuration"				
Dec 2008	CT_42	CP-080891	0012		Remove ambiguity in description of the 'duration' parameter in the	F	7.2.2	8.0.0	
					Notification Request method in Parlay X Terminal Location				
Sep 2009	CT_45	CP-090597	0013		Completion of Parlay X Terminal location for Release 8	F	8.0.0	8.1.0	
2009-12	-	-	-	-	Update to Rel-9 version (MCC)		8.1.0	9.0.0	

History

Document history							
V9.0.0	January 2010	Publication					